REGISTER OF DEPOSITS

Highways Act 1980 X

Commons Act 2006 X

DETAILS OF APPLICATION

Date Application received in prescribed form: 20/03/2021

Date by which any subsequent highways declaration must be lodged: 19/03/2041

<u>Parcel</u>

District	North He	rtfordshire	Parish		Knebw	rorth
Address and postcode buildings on each piec subject to the applicat which a postcode has assigned	ce of land ion to	Knebworth Knebworth	House, K	(nebworth Park	x, Old	SG3 6PY
Nearest town / city to	above	Stevenage				
OS 6 figure Grid Refe for a point within the a the land (if possible, fo postcode point above)	irea of Ó	TL 229 207				



NOTICE OF LANDOWNER DEPOSITS under Section 31(6) of the Highways Act 1980 and Section 15A(1) of the Commons Act 2006

HERTFORDSHIRE COUNTY COUNCIL

An application to deposit a map and statement under section 31(6) of the Highways Act 1980 and deposit a statement under section 15A(1) of the Commons Act 2006 has been made in relation to the land (or lands) described below and shown edged red on the accompanying map.

PLEASE NOTE: - This deposit may affect rights over the land described below. Deposits made under section 31(6) of the Highways Act 1980 may prevent deemed dedication of public rights of way over such land under section 31(1) of that Act. Deposits made under section 15A(1) of the Commons Act 2006 may affect the ability to register such land as a town or village green under section 15 of that Act. For further information please see guidance at https://www.gov.uk/guidance/town-and-village-greens-how-to-register

Description of land: - Knebworth House, Knebworth Park, Old SG3 6PY Knebworth

Name of the parish, ward or district in which the land is situated: Knebworth, North Hertfordshire

The deposit was submitted by Lord David Anthony Fromanteel Lytton Cobbold, Lady Christine Elizabeth Lytton Cobbold and Henry Fromanteel as trustees of the Lord Cobbold's 1985 Settlement and was received by this authority on 20/04/2021.

The authority maintains a register of maps, statements and declarations deposited under section 31A of the Highways Act 1980 and section 15B of the Commons Act 2006. This register can be accessed online at <u>www.hertfordshire.gov.uk/landownerdeposits</u> or can be inspected free of charge at Hertfordshire County Council, County Hall, Pegs Lane, Hertford, Hertfordshire, SG13 8DN during office hours between 9:00am and 5:00 pm

Signed on behalf of Hertfordshire County Council:

Name and position of Signatory: R. Cuthbert, Definitive Map & Enforcement Team Leader

Date: 20/04/2021

P	A	R	A	

	XTP -		
	ordshire		PART A
(_RoW / 20/04/2		ation relating to the Applica to which the Application re	
1	Name of ap	propriate authority to which the application is Hertfordshire County Counci	
2	Name and f	ull address (including postcode) of applicant:	
	Name:	Lord David Anthony Fromanteel Lytton Christine Elizabeth Lytton Cobbold and H Lytton Cobbold as trustees of the Lord Settlement	lenry Fromanteel
	Address:	C/O The Estate Office Knebworth House Knebworth Hertfordshire	
	Postcode:	SG3 6PY	
3	Status of ap	plicant (tick relevant box or boxes):	
	l am (a)	the owner of the land described in paragra	oh 4.
4	Insert descr and postcoc	iption of the land to which the application re le):	lates (including full address
	Knebworth I 6PY	House, Knebworth Park, Old Knebworth, Kn	ebworth, Hertfordshire SG3
5		urvey six-figure grid reference of a point withir ion relates (if known):	n the area of land(s) to which
	TL229207		
6	This deposit or boxes):	t comprises the following statement and/or de	eclarations (<i>tick relevant box</i>
	PAR PAR PAR	тс х	

¥

PART B

Statement under section 31(6) of the Highways Act 1980

The trustees of Lord Cobbold's 1985 Settlement are the owners of the land described in paragraph 4 of Part A as shown edged red on the map accompanying this statement.

No ways over the land shown on the accompanying map have been dedicated as highways.

Hertfordshire County Council

PART D

Statement under section 15A(1) of the Commons Act 2006

The trustees of the Lord Cobbold's 1985 Settlement are the owners of the land described in paragraph 4 of Part A of this form and shown edged red on the map accompanying this statement.

The trustees of the Lord Cobbold's 1985 Settlement wish to bring to an end any period during which persons may have indulged as of right in lawful sports and pastimes on the whole or any part of the land shown red on the map referenced above.

Hertfordshire County Council

5

PART E

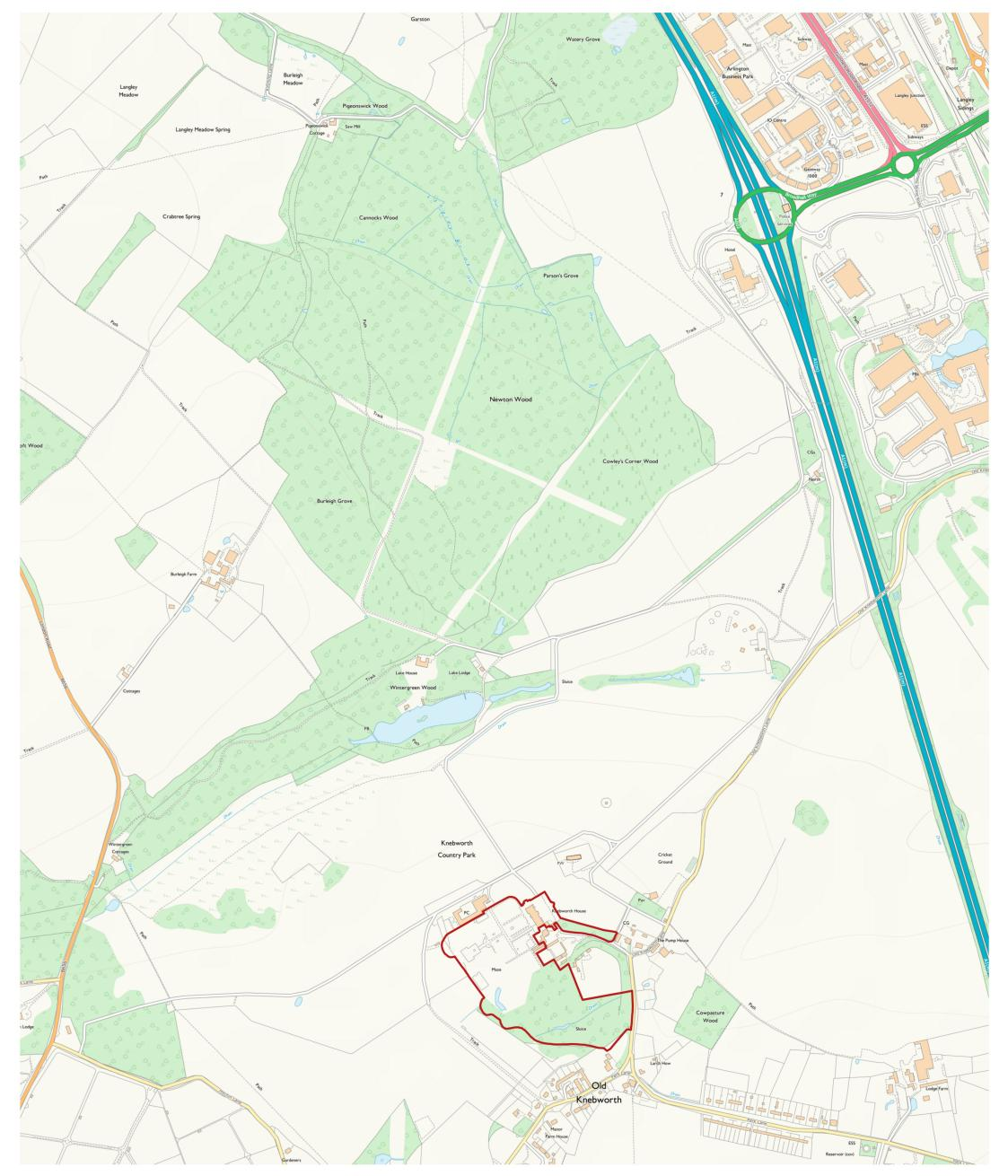
Additional information relevant to the application

On the 4th day of April 2011, the trustees of the Lord Cobbold's 1985 Settlement deposited with Hertfordshire County Council, being the appropriate council, a statement accompanied by a map showing their property in red which stated that no ways had been dedicated as highways over the trustees property shown edged red on the map accompanying that statement.

No additional ways have been dedicated over the land shown edged red on the maps referenced in Part B or in the statement dated 4th April 2011 and at the present time the trustees of the Lord Cobbold's 1985 Settlement have no intention of dedicating any public rights of way over the property.

Hertfordshire County Council

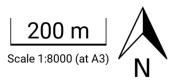


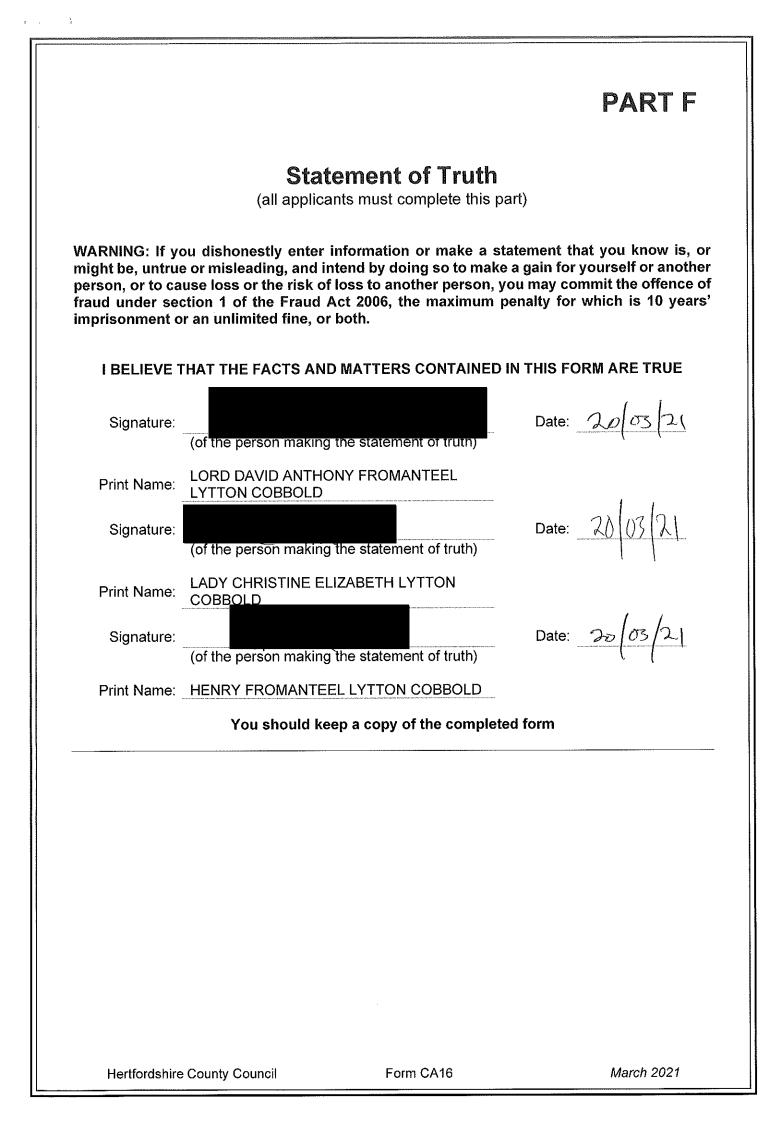


Produced on Mar 9, 2021.

© Crown copyright and database right 2021 (licence number 100059532).

Reproduction in whole or in part is prohibited without the prior permission of Ordnance Survey.





Data Protection Act 1998 Fair Processing Notice

The purpose of this Fair Processing Notice is to inform you of the use that will be made of your personal data, as required by the Data Protection Act 1998.

The appropriate authority (see explanation of definition in above guidance notes) in England is the data controller in respect of any personal data that you provide when you complete this form.

The information that you provide will be used by the appropriate authority in its duties to process applications to deposit statements, maps and declarations under section 31(6) the Highways Act 1980 and statements under section 15A(1) of the Commons Act 2006. The information you provide will also be used by the appropriate authority in its duty to upgrade the registers in which details of such deposits are recorded under the Dedicated Highways (Registers under Section 31A of the Highways Act 1980 (England) Regulations 2007 and the Commons (Registration of Town or Village Greens) and Dedicated Highways (Landowner Statements and Declarations) (England) Regulations 2013.

The appropriate authority is required by the legislation above to maintain a register which holds information provided in this form, which can be inspected online or in person by members of the public on request. It may also be required to release information, including personal data and commercial information, on request under the Environmental Information Regulations 2004 or the Freedom of Information Act 2000. However, the appropriate authority will not permit any unwarranted breach of confidentiality nor will they act in contravention of their obligations under the Data Protection Act 1998.

1

REGISTER OF DEPOSITS

Highways Act 1980 X

Commons Act 2006 X

DETAILS OF APPLICATION

Date Application received in prescribed form: 12/04/2021

Date by which any subsequent highways declaration must be lodged: 12/03/2041

<u>Parcel</u>

District	North He	rtfordshire	Parish		Knebw	rorth
Address and postcode buildings on each piec subject to the applicat which a postcode has assigned	ce of land ion to	Knebworth Knebworth	House, K	(nebworth Park	x, Old	SG3 6PY
Nearest town / city to	above	Stevenage				
OS 6 figure Grid Refe for a point within the a the land (if possible, fo postcode point above)	irea of Ó	TL 229 207				



NOTICE OF LANDOWNER DEPOSITS under Section 31(6) of the Highways Act 1980 and Section 15A(1) of the Commons Act 2006

HERTFORDSHIRE COUNTY COUNCIL

An application to lodge a declaration under section 31(6) of the Highways Act 1980 has been made in relation to the land (or lands) described below and shown edged red on the accompanying map.

PLEASE NOTE: - This deposit may affect rights over the land described below. Deposits made under section 31(6) of the Highways Act 1980 may prevent deemed dedication of public rights of way over such land under section 31(1) of that Act. Deposits made under section 15A(1) of the Commons Act 2006 may affect the ability to register such land as a town or village green under section 15 of that Act. For further information please see guidance at https://www.gov.uk/guidance/town-and-village-greens-how-to-register

Description of land: - Knebworth House, Knebworth Park, Old SG3 6PY Knebworth

Name of the parish, ward or district in which the land is situated: Knebworth, North Hertfordshire

The deposit was submitted by Lord David Anthony Fromanteel Lytton Cobbold, Lady Christine Elizabeth Lytton Cobbold and Henry Fromanteel as trustees of the Lord Cobbold's 1985 Settlement and was received by this authority on 20/04/2021.

The authority maintains a register of maps, statements and declarations deposited under section 31A of the Highways Act 1980 and section 15B of the Commons Act 2006. This register can be accessed online at <u>www.hertfordshire.gov.uk/landownerdeposits</u> or can be inspected free of charge at Hertfordshire County Council, County Hall, Pegs Lane, Hertford, Hertfordshire, SG13 8DN during office hours between 9:00am and 5:00 pm

Signed on behalf of Hertfordshire County Council:

Name and position of Signatory: R. Cuthbert, Definitive Map & Enforcement Team Leader

Date: 04/06/2021

	NY .			
Hertfor				PART A
20/04/202	¹ Inform		relating to the Applicant ar which the Application relates	
1	Name of a	ppropriat	e authority to which the application is addres Hertfordshire County Council	sed:
2	Name and	full addr	ess (including postcode) of applicant:	
	Name:	Chris Lytto	David Anthony Fromanteel Lytton Cobb tine Elizabeth Lytton Cobbold and Henry F n Cobbold as trustees of the Lord Cobbo ement	romanteel
	Address:	Kneb Kneb	The Estate Office worth House worth ordshire	
	Postcode	e: SG3	6PY	
3	Status of a	applicant	(tick relevant box or boxes):	
	l am (a)	the ov	wner of the land described in paragraph 4.	
4	Insert desc and postco		f the land to which the application relates (in	ncluding full address
	Knebworth 6PY	n House,	Knebworth Park, Old Knebworth, Knebworth	۱, Hertfordshire SG3
5			ix-figure grid reference of a point within the are tes (if known):	ea of land(s) to which
	TL229207			
6	This depos or boxes):	sit compr	ises the following statement and/or declaration	ons (<i>tick relevant box</i>
	PAF	RT B RT C RT D	X ✓ X	
(1				

PART C

Declaration under section 31(6) of the Highways Act 1980

- 1 The trustees of the Lord Cobbold's 1985 Settlement are the owners of the land described in paragraph 4 of Part A of this form and shown edged red on the map lodged with Hertfordshire County Council on 20th March 2021.
- 2 On the 20th day of March 2011 the trustees of the Lord Cobbold's 1985 Settlement deposited with Hertfordshire County Council, being the appropriate council, a statement accompanied by a map showing their property in red which stated that:

No ways had been dedicated as highways over the trustees of the Lord Cobbold's 1985 Settlement's property.

3 No additional ways have been dedicated over the land shown red on the map referenced in paragraph 1 above since the statement dated 20th March 2021 referred to in paragraph 2 above and at the present time the trustees of the Lord Cobbold's 1985 Settlement have no intention of dedicating any public rights of way over the property.

1 PART E Additional information relevant to the application Hertfordshire County Council Form CA16 March 2021

	PART F
Statement of Truth (all applicants must complete this part)	
WARNING: If you dishonestly enter information or make a statement might be, untrue or misleading, and intend by doing so to make a gain f person, or to cause loss or the risk of loss to another person, you may fraud under section 1 of the Fraud Act 2006, the maximum penalty f imprisonment or an unlimited fine, or both.	or yourself or another commit the offence of
I BELIEVE THAT THE FACTS AND MATTERS CONTAINED IN THIS	FORM ARE TRUE
Signature: Date (of the person making the statement of truth)	e: 12 4 21
Print Name: LORD DAVID ANTHONY FROMANTEEL	
Signature: Date (of the person making the statement of truth)	e: <u>R/4/21</u>
Print Name: LADY CHRISTINE ELIZABETH LYTTON	
Signature: Dat (of the person making the statement of truth)	e: 12/4/21
Print Name: HENRY FROMANTEEL LYTTON COBBOLD	
You should keep a copy of the completed form	
Hertfordshire County Council Form CA16	March 2021

Data Protection Act 1998 Fair Processing Notice

The purpose of this Fair Processing Notice is to inform you of the use that will be made of your personal data, as required by the Data Protection Act 1998.

The appropriate authority (see explanation of definition in above guidance notes) in England is the data controller in respect of any personal data that you provide when you complete this form.

The information that you provide will be used by the appropriate authority in its duties to process applications to deposit statements, maps and declarations under section 31(6) the Highways Act 1980 and statements under section 15A(1) of the Commons Act 2006. The information you provide will also be used by the appropriate authority in its duty to upgrade the registers in which details of such deposits are recorded under the Dedicated Highways (Registers under Section 31A of the Highways Act 1980 (England) Regulations 2007 and the Commons (Registration of Town or Village Greens) and Dedicated Highways (Landowner Statements and Declarations) (England) Regulations 2013.

The appropriate authority is required by the legislation above to maintain a register which holds information provided in this form, which can be inspected online or in person by members of the public on request. It may also be required to release information, including personal data and commercial information, on request under the Environmental Information Regulations 2004 or the Freedom of Information Act 2000. However, the appropriate authority will not permit any unwarranted breach of confidentiality nor will they act in contravention of their obligations under the Data Protection Act 1998.