REGISTER OF DEPOSITS

- **Ніднways Аст 1980***
- COMMONS ACT 2006*

X
X

(* tick if applicable or specify N/A)

DETAILS OF APPLICATION

Date Application received in prescribed form	14/08/2019
Date by which any subsequent highways declaration must be lodged	13/08/2039

<u>Parcel</u>

District	North Herts	Parish	St Paul's Walden
Address and	d postcode of buildings	0	al Land within the Parish of Valden and Kings Walden
	ce of land subject to the to which a postcode has ned	0	e Bottom Farm Hitchin, Herts,
Nearest tow	n/city to above	Hitchin	
for a point w	Grid Reference(s) vithin the area of the land for postcode point above)	TL 180 21	8



NOTICE OF LANDOWNER DEPOSITS under Section 31(6) of the Highways Act 1980 and Section 15A(1) of the Commons Act 2006 HERTFORDSHIRE COUNTY COUNCIL

An application to deposit a map and statement under section 31(6) of the Highways Act 1980 and deposit a statement under section 15A(1) of the Commons Act 2006 has been made in relation to the land (or lands) described below and shown edged red on the accompanying map.

PLEASE NOTE:

This deposit may affect rights over the land described below. Deposits made under section 31(6) of the Highways Act 1980 may prevent deemed dedication of public rights of way over such land under section 31(1) of that Act. Deposits made under section 15A(1) of the Commons Act 2006 may affect the ability to register such land as a town or village green under section 15 of that Act. For further information please see guidance at https://www.gov.uk/guidance/town-and-village-greens-how-to-register

Description of the land:

Agricultural Land within the Parish of St Paul's Walden and Kings Walden, Stagenhoe Bottom Farm, Whitwell, Hitchin, Herts, SG4 8JN

Name of the parish, ward or district in which the land is situated: St Paul's Walden and Kings Walden, North Herts

The deposit was submitted by Tim Robert and was received by this authority on 14th August 2019.

The authority maintains a register of maps, statements and declarations deposited under section 31A of the Highways Act 1980 and section 15B of the Commons Act 2006. This register can be accessed online at <u>www.hertfordshire.gov.uk/landownerdeposits</u> or can be inspected free of charge at Hertfordshire County Council, County Hall, Pegs Lane, Hertford, Hertfordshire, SG13 8DN during office hours between 9:00am and 5:00 pm

Signed on behalf of Hertfordshire County Council:

Name and position of Signatory: R. Cuthbert, Definitive Map & Enforcement Team Leader **Date**: 14th August 2019

			PART A
	to w	relating to the Ap hich the Applicati (all applicants must complete	on relates
1	Name of appropriate	e authority to which the applic Hertfordshire County C	
2	Name and full addre	ess (including postcode) of a	oplicant:
	Name: Tim Ro Address: Stager Whitwo Hitchin Herts	nhoe Bottom Farm ell	Hertfordshire County Council
	Postcode: SG4 8	JN	Date: 14th August 2019
3	i am (a) ☑ the ov (b) □ makin behalf		in paragraph 4. atements/declarations it contains on who is the owner of the land(s)
4	Insert description address and postco		e application relates (including full
	Description of Land(s):	Agricultural Land withi and Kings Walden	n the Parish of St Pauls Walden
	Full address: Postcode	Stagenhoe Bottom Fan SG4 8JN	m. Whitwell, Hitchin Herts
5		six-figure grid reference(s) of on relates (if known):	a point within the area of land(s) to
	TL18075 21859		
6	This deposit compr box or boxes):	rises the following statement	(s) and/or declarations (tick relevant
	PART B PART C PART D		

(delete Parts B, C or D fro			
	1.2		
2			
			36
			X.
			2
			146' 2 146

PART B

Statement under section 31(6) of the Highways Act 1980

I am the owner of the land described in paragraph 4 of Part A of this form and shown edged in red on the map accompanying this statement.

Ways shown on the accompanying map are byways open to all traffic. N/a

Ways shown on the accompanying map are restricted byways. N/a

Ways shown on the accompanying map are public bridleways. N/a


Ways shown blue on the accompanying map are public footpaths.

No ways over the land shown on the accompanying map have been dedicated as highways.

Hertfordshire County Council

Form CA16

September 2013



PART D

Statement under section 15A(1) of the Commons Act 2006

Timothy Roberts is the owner of the land described in paragraph 4 of Part A of this form and shown edged red on the map accompanying this statement/deposited with Hertfordshire County Council on 30/7/19.


I Timothy Roberts wish to bring to an end any period during which persons may have indulged as of right in lawful sports and pastimes on the whole or any part of the land shown edged in red on the accompanying map referenced above.

Hertfordshire County Council


Form CA16

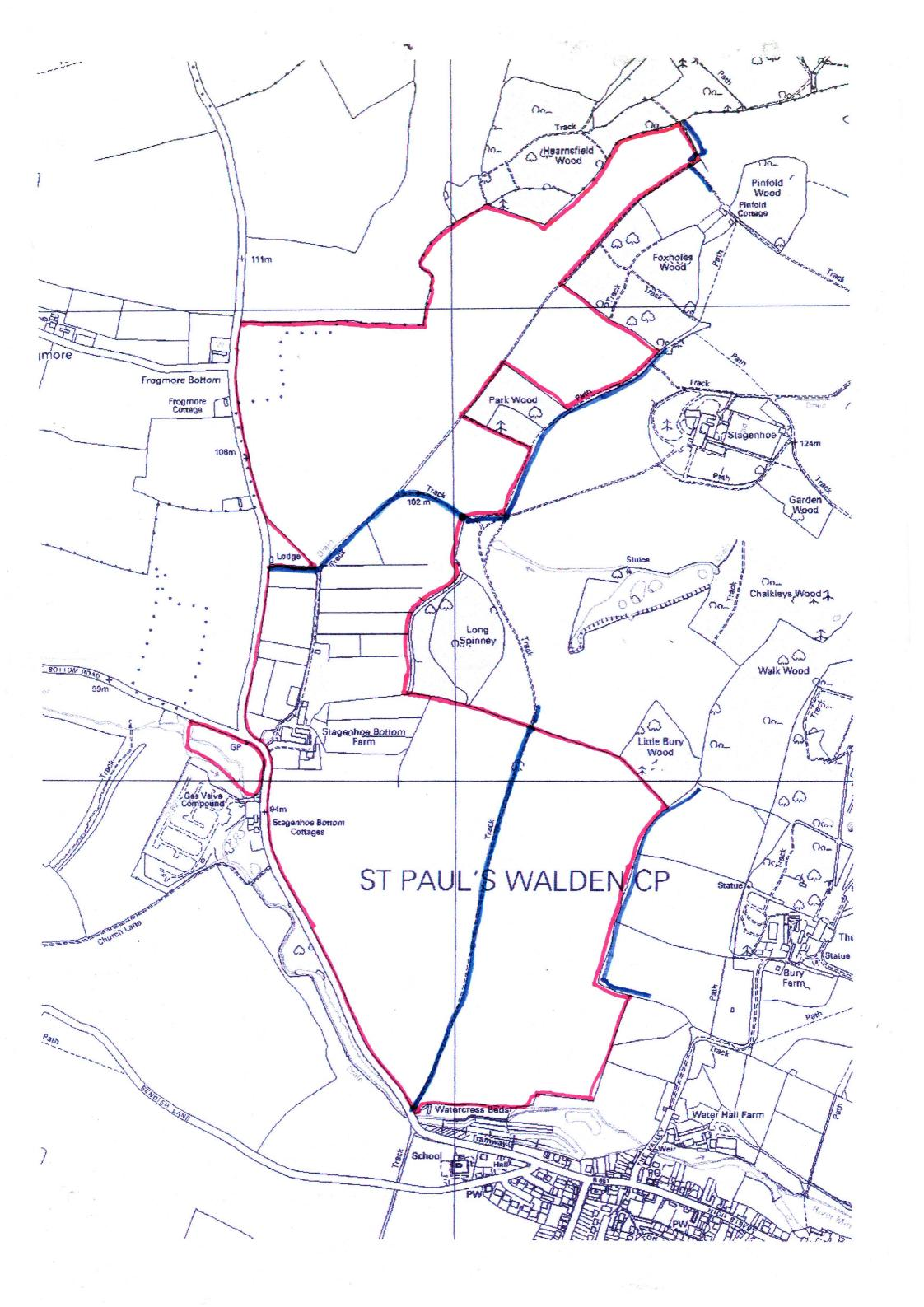
September 2013

ħ.



- ⁴¹	PART F
	atement of Truth licants must complete this part)
might be, untrue or misleading, another person, or to cause loss	er information or make a statement that you know is, or and intend by doing so to make a gain for yourself or or the risk of loss to another person, you may commit the f the Fraud Act 2006, the maximum penalty for which is 10 ed fine, or both.
I BELIEVE THAT THE FACTS	AND MATTERS CONTAINED IN THIS FORM ARE TRUE
Signature: (of the person mak	Date: 30/7/19
Print Name: TIMOTHT	ROBERTS.
	keep a copy of the completed form
Data	Protection Act 1998 air Processing Notice
Data F	Protection Act 1998 air Processing Notice
Data F The purpose of this Fair Processin personal data, as required by the Da The appropriate authority (see expla	Protection Act 1998 air Processing Notice
Data F The purpose of this Fair Processin personal data, as required by the Da The appropriate authority (see expla data controller in respect of any personal the information that you provide w applications to deposit statements, 1980 and statements under section will also be used by the appropriate such deposits are recorded under Highways Act 1980 (England) Re	Protection Act 1998 air Processing Notice g Notice is to inform you of the use that will be made of your the Protection Act 1998.
Data F The purpose of this Fair Processin personal data, as required by the Da The appropriate authority (see expla data controller in respect of any personal data controller in respect of any personal the information that you provide w applications to deposit statements, 1980 and statements under section will also be used by the appropriate such deposits are recorded under Highways Act 1980 (England) Re Village Greens) and Dedicated Hi Regulations 2013. The appropriate authority is require information provided in this form, v public on request. It may also be commercial information, on request Freedom of Information Act 200	Protection Act 1998 air Processing Notice a Notice is to inform you of the use that will be made of your the Protection Act 1998. Ination of definition in above guidance notes) in England is the sonal data that you provide when you complete this form. If be used by the appropriate authority in its duties to process maps and declarations under section 31(6) the Highways Act 15A(1) of the Commons Act 2006. The information you provide authority in its duty to upgrade the registers in which details of the Dedicated Highways (Registers under Section 31A of the guidations 2007 and the Commons (Registration of Town or





REGISTER OF DEPOSITS

- HIGHWAYS ACT 1980*
- COMMONS ACT 2006*

X	
X	

(* tick if applicable or specify N/A)

DETAILS OF APPLICATION

Date Application received in prescribed form	20/08/2019
Date by which any subsequent highways declaration must be lodged	19/08/2039

Parcel

District	North Herts	Parish	St Paul's Walden
Address and	d postcode of buildings	•	Land within the Parish of alden and Kings Walden
	ce of land subject to the to which a postcode has ted	•	Bottom Farm itchin, Herts,
Nearest tow	n/city to above	Hitchin	
for a point w	Grid Reference(s) vithin the area of the land for postcode point above)	TL 180 218	5



NOTICE OF LANDOWNER DEPOSITS under Section 31(6) of the Highways Act 1980 and Section 15A(1) of the Commons Act 2006 HERTFORDSHIRE COUNTY COUNCIL

An application to lodge a declaration under section 31(6) of the Highways Act 1980 has been made in relation to the land (or lands) described below and shown edged red on the accompanying map.

PLEASE NOTE:

This deposit may affect rights over the land described below. Deposits made under section 31(6) of the Highways Act 1980 may prevent deemed dedication of public rights of way over such land under section 31(1) of that Act. Deposits made under section 15A(1) of the Commons Act 2006 may affect the ability to register such land as a town or village green under section 15 of that Act. For further information please see guidance at https://www.gov.uk/guidance/town-and-village-greens-how-to-register

Description of the land:

Agricultural Land within the Parish of St Paul's Walden and Kings Walden Stagenhoe Bottom Farm, Whitwell, Hitchin, Herts, SG4 8JN

Name of the parish, ward or district in which the land is situated: St Paul's Walden and Kings Walden, North Herts

The deposit was submitted by Tim Roberts and was received by this authority on 16th August 2019.

The authority maintains a register of maps, statements and declarations deposited under section 31A of the Highways Act 1980 and section 15B of the Commons Act 2006. This register can be accessed online at <u>www.hertfordshire.gov.uk/landownerdeposits</u> or can be inspected free of charge at Hertfordshire County Council, County Hall, Pegs Lane, Hertford, Hertfordshire, SG13 8DN during office hours between 9:00am and 5:00 pm

Signed on behalf of Hertfordshire County Council:

Name and position of Signatory: R. Cuthbert, Definitive Map & Enforcement Team Leader **Date**: 20th August 2019

				PART A
	Inform	to whi	elating to the Apicat ich the Applicat applicants must complet	
1	Name of ap	propriate a He	uthority to which the app artfordshire County	lication is addressed: Council
2	Name and	full address	(including postcode) of a	applicant:
	Name:	Tim Robe		
	Address:	Stagenho Whitwell	e Bottom Farm	Hertfordshire County Council
		Hitchin	₩₩₩₩₩₩₩₩₩₩₩₩₩₩₩₩₩₩₩₩₩₩₩₩₩₩₩₩₩₩₩₩₩₩₩₩₩	RECEIVED
		Herts		
	Postcode	SG4 8JN		
	, valuuug.		₩₩₩₩₩₩₩₩₩₩₩₩₩₩₩₩₩₩₩₩₩₩₩₩₩₩₩₩₩₩₩₩₩₩₩₩₩	Date: 16th Angust 2019
3	Status of a	oplicant (ticl	< relevant box or boxes):	Date
	(a) № (b) □	making the behalf of	[insert name of owne	tatements/declarations it contains on r] who is the owner of the land(s) ny capacity as [insert details].
4		cription of t d postcode)		ne application relates (including full
	Descriptio Land(s):	n of	Agricultural Land with and Kings Walden	hin the Parish of St Pauls Walden
	Full addre Postcode	SS:	Stagenhoe Bottom Fa	arm. Whitwell, Hitchin Herts
5			figure grid reference(s) c elates (if known):	of a point within the area of land(s) to
	TL18075	21859		
		eit comprise	s the following statemen	nt(s) and/or declarations (tick relevant
6	This deposion to the second se	-		
6	box or box PAI PAI	-		

Y.

- K

PART C

Declaration under section 31(6) of the Highways Act 1980

- 1 I am the owner of the land described in paragraph 4 of Part A of this form and shown edged in red on the map [accompanying this deelaration/lodged with Hertfordshire County Council on 30/7/2019
- 2 On the 30th day of July 2019 I Timothy Roberts deposited with Herts County Council, being the appropriate council, a statement accompanied by a map showing Stagenhoe Farmers property in red which stated that:

the ways shown in blue on that map accompanying this declaration had been dedicated as footpaths]

No other ways had been dedicated as highways over Stagenhoe Farmers property.

- [3 On the 30th day of July 2019 I Timothy Roberts deposited with Hertfordshire County Council, being the appropriate council, a declaration dated 30/7/19, stating that no additional ways [other than those marked in the appropriate colour on the map accompanying that declaration had been dedicated as byways open to all traffic, restricted byways, bridleways, footpaths since the deposit of the statement referred to in paragraph 2 above.]
- 4 No additional ways have been dedicated over the land edged red on the map [accempanying this declaration/referenced in paragraph 1 above] since the statement dated 30/7/19 referenced to in paragraph 2 above since the date of the declaration referred to in paragraph 3 above other than those byways open to all traffic, restricted byways, bridleways, footpaths marked in the appropriate colour on the map accompanying this declaration and at the present time I have no intention of dedicating any more public rights of way over Stagenhoe Farmers property.

Hertfordshire County Council

Form CA16

September 2013

	PART F
Statement of Truth (all applicants must complete this part)	
WARNING: If you dishonestly enter information or make a statement might be, untrue or misleading, and intend by doing so to make a another person, or to cause loss or the risk of loss to another person, offence of fraud under section 1 of the Fraud Act 2006, the maximum p years' imprisonment or an unlimited fine, or both.	gain for yourself or you may commit the
I BELIEVE THAT THE FACTS AND MATTERS CONTAINED IN THIS I	FORM ARE TRUE
Signature: Date (of the person making the statement of truth)	: 7/8/19
Print Name: TIMOTHY ROBERTS.	
You should keep a copy of the completed form	
Data Protection Act 1998 Fair Processing Notice	
The purpose of this Fair Processing Notice is to inform you of the use that personal data, as required by the Data Protection Act 1998.	at will be made of your
The appropriate authority (see explanation of definition in above guidance r data controller in respect of any personal data that you provide when you co	
The information that you provide will be used by the appropriate authority applications to deposit statements, maps and declarations under section 3 1980 and statements under section 15A(1) of the Commons Act 2006. The will also be used by the appropriate authority in its duty to upgrade the regis such deposits are recorded under the Dedicated Highways (Registers und Highways Act 1980 (England) Regulations 2007 and the Commons (Re Village Greens) and Dedicated Highways (Landowner Statements and D Regulations 2013.	31(6) the Highways Act information you provide sters in which details of der Section 31A of the egistration of Town or
The appropriate authority is required by the legislation above to maintain information provided in this form, which can be inspected online or in persoublic on request. It may also be required to release information, include	son by members of the ding personal data and
commercial information, on request under the Environmental Information, include commercial information, on request under the Environmental Information F Freedom of Information Act 2000. However, the appropriate authorit unwarranted breach of confidentiality nor will they act in contravention of the Data Protection Act 1998.	y will not permit any