HCC Registry ref:	/	/
-------------------	---	---

REGISTER OF DEPOSITS

- **HIGHWAYS ACT 1980***

X

Commons Act 2006*

X

(* tick if applicable or specify N/A)

DETAILS OF APPLICATION

Date Application received in prescribed form 26/03/18

Date by which any subsequent highways 25/03/38

declaration must be lodged

<u>Parcel</u>

District North Herts Parish Hitchin

Address and postcode of buildings on each piece of land subject to the application to which a postcode has been assigned

North Hertfordshire College Cambridge Road
Hitchin
SG4 0JD

Nearest town/city to above Hitchin

(if possible for postcode point above)

(if possible for postcode point above)

OS 6 figure Grid Reference(s) TL 199 297 for a point within the area of the land

District Stevenage Parish Stevenage

Address and postcode of buildings on each piece of land subject to the application to which a postcode has been assigned

North Hertfordshire College Monkswood Way
Stevenage
SG1 1LA

Nearest town/city to above Stevenage

OS 6 figure Grid Reference(s) TL 238 235 for a point within the area of the land



NOTICE OF LANDOWNER DEPOSITS under

Section 31(6) of the Highways Act 1980 and Section 15A(1) of the Commons Act 2006

HERTFORDSHIRE COUNTY COUNCIL

An application to deposit a map and statement under section 31(6) of the Highways Act 1980 and deposit a statement under section 15A(1) of the Commons Act 2006 has been made in relation to the land (or lands) described below and shown edged red on the accompanying map.

PLEASE NOTE:

This deposit may affect rights over the land described below. Deposits made under section 31(6) of the Highways Act 1980 may prevent deemed dedication of public rights of way over such land under section 31(1) of that Act. Deposits made under section 15A(1) of the Commons Act 2006 may affect the ability to register such land as a town or village green under section 15 of that Act. For further information please see guidance at https://www.gov.uk/guidance/town-and-village-greens-how-to-register

Description of the land:

North Hertfordshire College, Cambridge Road, Hitchin, SG4 0JD North Hertfordshire College, Monkswood Way, Stevenage, SG1 1LA

Name of the parish, ward or district in which the land is situated: North Herts district and Hitchin parish; Stevenage district and parish

The deposit was submitted by North Hertfordshire College and was received by this authority on 26th March 2018.

The authority maintains a register of maps, statements and declarations deposited under section 31A of the Highways Act 1980 and section 15B of the Commons Act 2006. This register can be accessed online at www.hertfordshire.gov.uk/landownerdeposits or can be inspected free of charge at Hertfordshire County Council, County Hall, Pegs Lane, Hertford, Hertfordshire, SG13 8DN during office hours between 9:00am and 5:00 pm

Signed on behalf of Hertfordshire County Council: /

Name and position of Signatory: R. Cuthbert Team Leader Access & Rights of Way

Date: 29th March 2018

PART A

Information relating to the Applicant and Land to which the Application relates

(all applicants must complete this part)

	Name and full address (including postcode) of applicant:		Hertfordshire County Coun		
	Name and full address (including		s (including postcode) of applicant.	RECEIVED	
	Name: Stephen			INCULIVED	
	Address:		rtfordshire College		
		Cambridg Hitchin	je Road	A	
		Hertfords	hire	Date: 26th, March, 201	
	Postcode:				
	Status of ap	oplicant (tic	k relevant box or boxes):		
	l am				
	(a) 🔲		er of the land(s) described in parag	•	
	(b)	_	is application and the statements/declarations it contains on North Hertfordshire College who is the owner of the land(s)		
			in paragraph 4 and in my capacit		
		•	the land(s) to which the applica	tion relates (including full	
	address and Description).		
	Land(s):		Land at North Hertfordshire College, Hitchin Centre,		
	Land(s):		Land at North Hertfordshire Coll	ege, Hitchin Centre,	
	Land(s):		Land at North Hertfordshire Coll including playing fields and asso		
	Land(s):		including playing fields and asso	ociated access routes	
	Land(s):		including playing fields and associated at North Hertfordshire Coll	ege, Stevenage Centre,	
	Land(s):		including playing fields and asso	ege, Stevenage Centre,	
	Full addres	ss:	Land at North Hertfordshire Collincluding car parks and associate North Hertfordshire College, H	ege, Stevenage Centre, ted access routes	
	Full addres	ss:	Land at North Hertfordshire Collincluding car parks and associate North Hertfordshire College, Hoad, Herts,	ege, Stevenage Centre, ted access routes	
		ss:	Land at North Hertfordshire Collincluding car parks and associated North Hertfordshire College, Head Herts	ege, Stevenage Centre, ted access routes itchin Centre, Cambridge	
	Full addres	ss:	Land at North Hertfordshire Collincluding car parks and associate North Hertfordshire College, Hoad, Herts,	ege, Stevenage Centre, ted access routes itchin Centre, Cambridge	
	Full addres Postcode Full addres		Land at North Hertfordshire Collincluding car parks and associate North Hertfordshire College, H. Road, Herts, SG4 0JD North Hertfordshire College, Ste Monkswood Way, Herts,	ege, Stevenage Centre, ted access routes itchin Centre, Cambridge	
	Full addres		Land at North Hertfordshire Collincluding car parks and associate North Hertfordshire College, Herts, SG4 0JD North Hertfordshire College, Ste	ege, Stevenage Centre, ted access routes itchin Centre, Cambridge	
	Full addres Postcode Full addres Postcode	ss:	Land at North Hertfordshire Collincluding car parks and associate North Hertfordshire College, H. Road, Herts, SG4 0JD North Hertfordshire College, Ste Monkswood Way, Herts, SG1 1LA	ege, Stevenage Centre, ted access routes itchin Centre, Cambridge evenage Centre,	
	Full addres Postcode Full addres Postcode Ordnance S	ss: Survey six-f	Land at North Hertfordshire Collincluding car parks and associate North Hertfordshire College, H. Road, Herts, SG4 0JD North Hertfordshire College, Ste Monkswood Way, Herts,	ege, Stevenage Centre, ted access routes itchin Centre, Cambridge evenage Centre,	

Form CA16

September 2013

Hertfordshire County Council

6	This deposit cor box or boxes):	mprises the following	g statement(s) and/or declar	ations (<i>tick relevant</i>
	PART B PART C PART D			
	(delete Parts B,	C or D from the form	n below where not applicable)):
ŀ	Hertfordshire County (Council	Form CA16	September 2013

PART B

Statement under section 31(6) of the Highways Act 1980

North Hertfordshire College is the owner of the land described in paragraph 4 of Part A of this form and shown edged red on the map accompanying this statement.

No ways over the land shown red on the accompanying map have been dedicated as highways.

PART D

Statement under section 15A(1) of the Commons Act 2006

North Hertfordshire College is the owner of the land described in paragraph 4 of Part A of this form and shown edged red on the map accompanying this statement.

North Hertfordshire College wishes to bring to an end any period during which persons may have indulged as of right in lawful sports and pastimes on the whole or any part of the land shown red on the accompanying map.

PART F

Statement of Truth

(all applicants must complete this part)

WARNING: If you dishonestly enter information or make a statement that you know is, or might be, untrue or misleading, and intend by doing so to make a gain for yourself or another person, or to cause loss or the risk of loss to another person, you may commit the offence of fraud under section 1 of the Fraud Act 2006, the maximum penalty for which is 10 years' imprisonment or an unlimited fine, or both.

I BELIEVE	THAT THE FACTS AND MAT	TERS CONTAINED I	N THIS FORM	ARE TRUE
Signature:			Date:	77-03-2018

e statement of truth)

Print Name: S. S. FRANCIS

You should keep a copy of the completed form

Data Protection Act 1998 Fair Processing Notice

The purpose of this Fair Processing Notice is to inform you of the use that will be made of your personal data, as required by the Data Protection Act 1998.

The appropriate authority (see explanation of definition in above guidance notes) in England is the data controller in respect of any personal data that you provide when you complete this form.

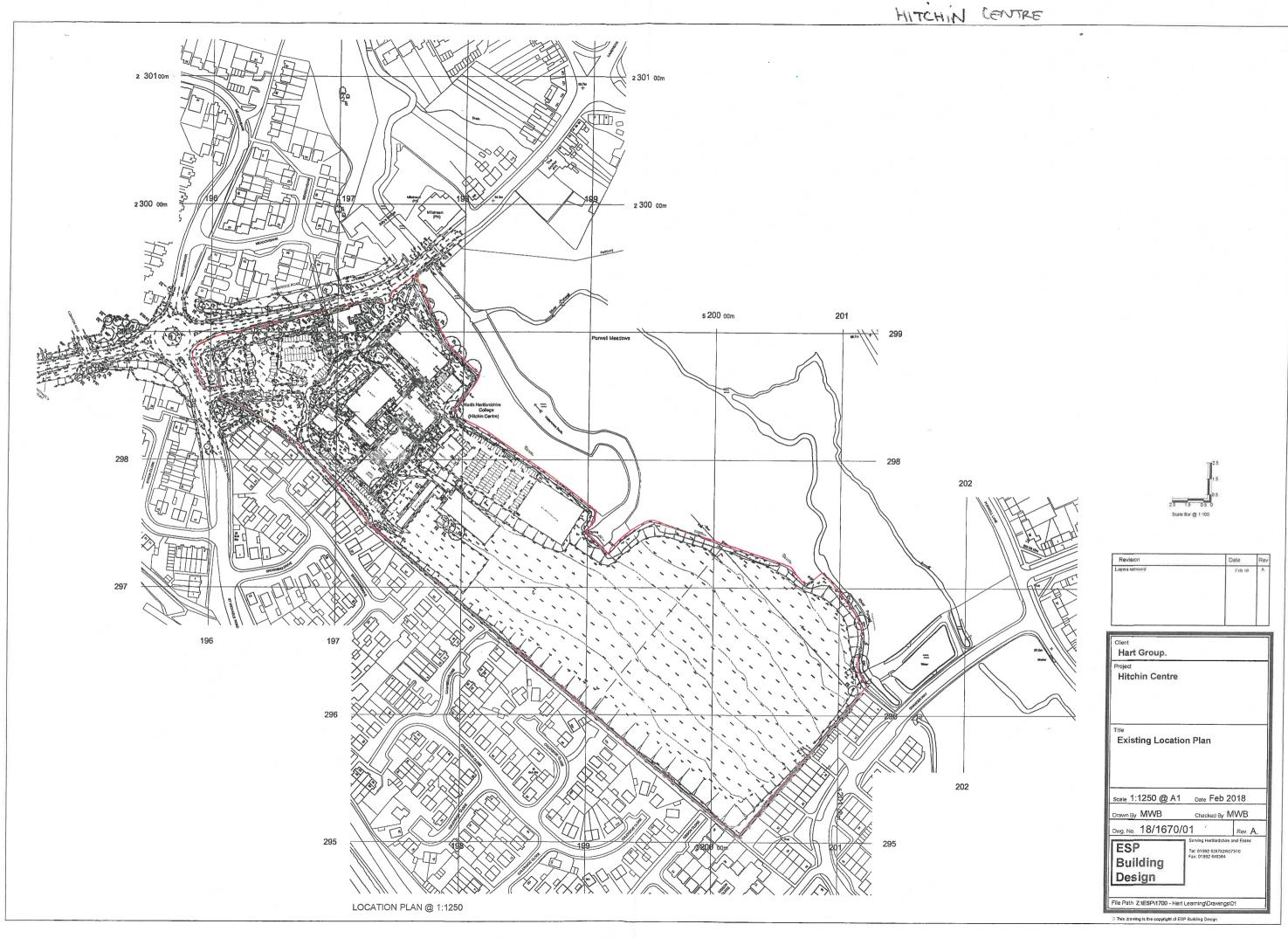
The information that you provide will be used by the appropriate authority in its duties to process applications to deposit statements, maps and declarations under section 31(6) the Highways Act 1980 and statements under section 15A(1) of the Commons Act 2006. The information you provide will also be used by the appropriate authority in its duty to upgrade the registers in which details of such deposits are recorded under the Dedicated Highways (Registers under Section 31A of the Highways Act 1980 (England) Regulations 2007 and the Commons (Registration of Town or Village Greens) and Dedicated Highways (Landowner Statements and Declarations) (England) Regulations 2013.

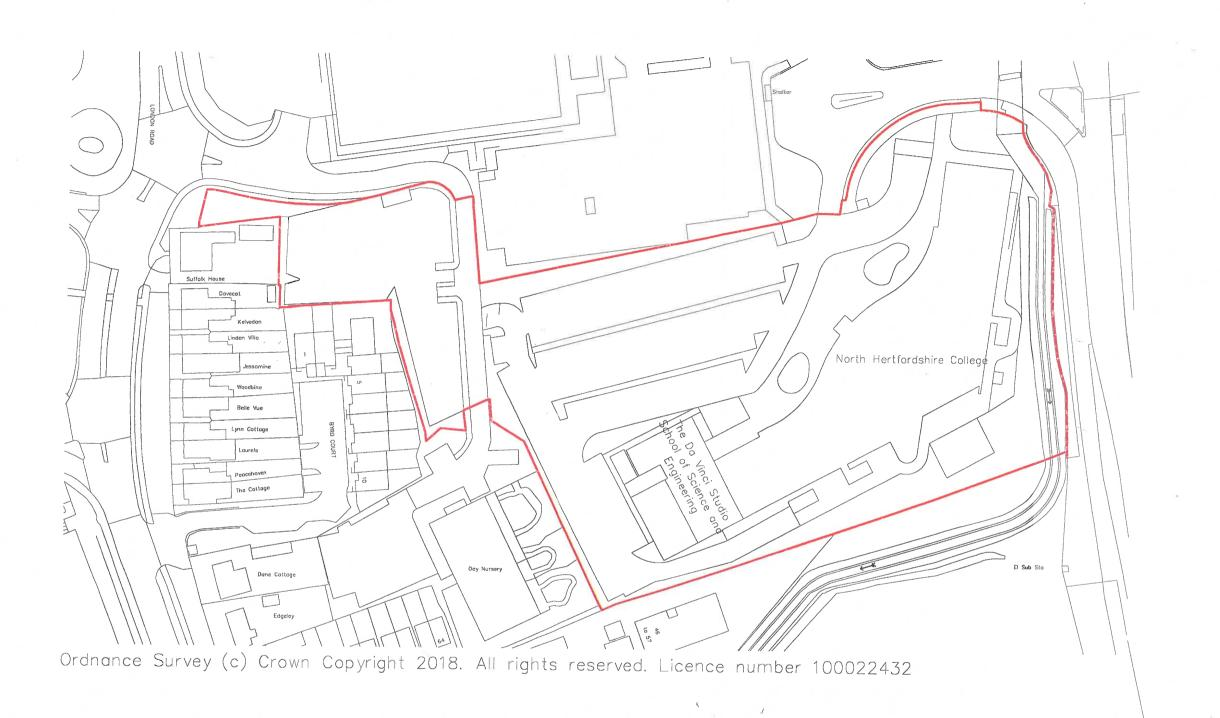
The appropriate authority is required by the legislation above to maintain a register which holds information provided in this form, which can be inspected online or in person by members of the public on request. It may also be required to release information, including personal data and commercial information, on request under the Environmental Information Regulations 2004 or the Freedom of Information Act 2000. However, the appropriate authority will not permit any unwarranted breach of confidentiality nor will they act in contravention of their obligations under the Data Protection Act 1998.

Hertfordshire County Council

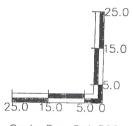
Form CA16

September 2013





Location Plan



Scale Bar @ 1:500

Revision	Date	Re
		1

	Client Hart Group.
	Project Stevenage
- L	Title
W. 2/4 -	Existing Location Plan

Scale 1:500 @	A1 Date March 2018
Drawn By MWB	Checked By MWB
Dwg. No. 18/17(07/01 Rev.
ESP	Serving Hertfordshire and Essex Tel: 01992 639782/637510 Fax: 01992 640364

Building Design Tel: 01992 639782/637510 Fax: 01992 640364

File Path Z: \ESP\1707 - Hort Learning\01

© This drawing is the copyright of ESP Building Design.