### DEPOSIT OF STATEMENT AND PLAN SECTION 31(6) OF THE HIGHWAYS ACT 1980

- 1. I am and have been since the 11th June 2007 the owner of the land known as Land at Warrengate Farm and Allotments and Adjoining Land at Tewin more particularly delineated on the plans accompanying this declaration and thereon edged in red.
- 2. The aforementioned land lies in the Parishes of Hertingfordbury CP and Tewin CP
- 3. The ways coloured purple on the said plans have been dedicated as footpaths
- 4. No other ways over the land have been dedicated as highways
- 5. The deposit shall comprise this statement and accompanying plans

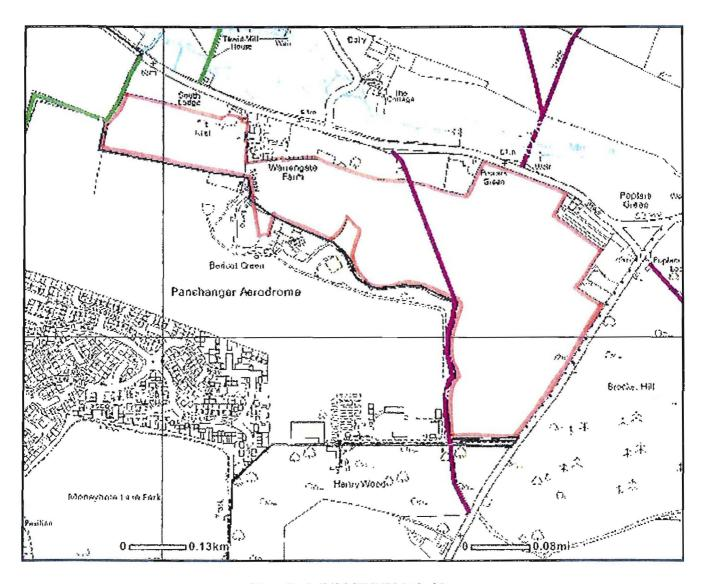
Signed:

Name: Mr J Barton

Tuckers Barn Nether Compton Nr. Sherborne Dorset DT9 4PZ

Date: 2-10-12

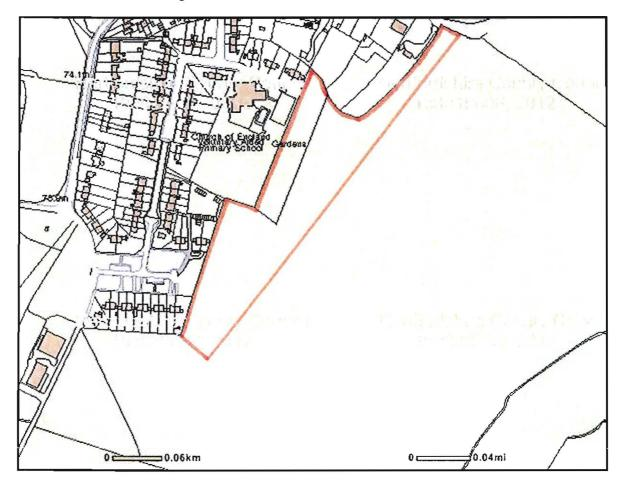
## Definitive Map Extract for the land at Warrengate Farm



Plan Ref: FJN/HG/50178\_02

Signed:	(Landowner)	1			•
Dated:	240	(Votace)	201	2-	

## Definitive Map Extract for Allotments and Land at Tewin



## Plan Ref FJN/HG/50178\_01

Signed	: (Landowner)			J
Dated:	220	Ůс	kavei	 2012

#### STATUTORY DECLARATION

## SECTION 31(6) of the HIGHWAYS ACT 1980

We, Mr J A Barton and Mrs Z M Barton DO SOLEMNLY AND SINCERELY DECLARE as follows:

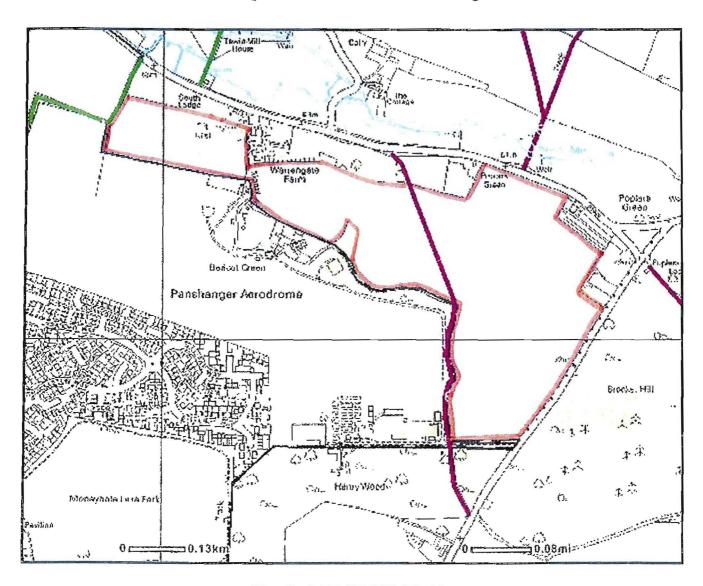
- 1. We are and have been since 11 June 2007 the owners of the land known as Warrengate Farm and Allotments and Adjoining Land at Tewin more particularly delineated on the plans accompanying this declaration and thereon edged in red.
- 2. On the 3 day of October 2012 we deposited with Hertfordshire County Council, being the appropriate Council, a statement accompanied by two plans delineating our property by red edging which stated that the way coloured purple on the said plans and the plans accompanying this declaration had been dedicated as a footpath, no other ways had been dedicated as highways over our property.
- 3. No additional ways have been dedicated over land edged red on the plans accompanying this declaration since the statement dated 3 October 2012 referred to in 2 above other than the footpath marked in the appropriate colour on the plans accompanying this declaration and at the present time we have no intention of dedicating any more public rights of way over our property.

-011

of of

the Statutory Declaration A	this solemn2012 conscient ct 1835.	declaration ntiously believing	on the it to be true	and by v	/ /irtue
dorse	ap Street one 3Pa				
By: (Landowner(s))	and		1	2 <u>u</u>	
Before me:(Commissioner for Oaths o	 r Justice of the Peace	or Solicitor)	Soli Dyne Drewet 11 Cheap Str Sherborne Do	eet	

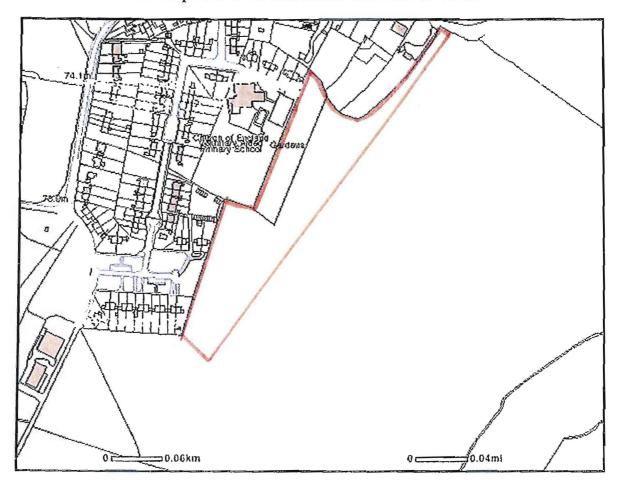
## Definitive Map Extract for the land at Warrengate Farm



Plan Ref: FJN/HG/50178\_02

Signed: (La	ndowner	(s))	)	··········		
Signed: (Co			aths or Jus	tice of the	Peace or So	licitor)
Dated:		29h	Ochson	er 291	20	

## Definitive Map Extract for Allotments and Land at Tewin



# Plan Ref FJN/HG/50178\_01

N.	1	<i>(</i> .	
Signed: (Landown)	ww		
(Landown	er(s))		
	AND DESCRIPTION OF THE PERSON		
	3	0	
Signed:			
(Commiss	ioner for Oaths c	or Justice of the Po	eace of Solicitor)
Dated:	490 0	Weer 201.	2